


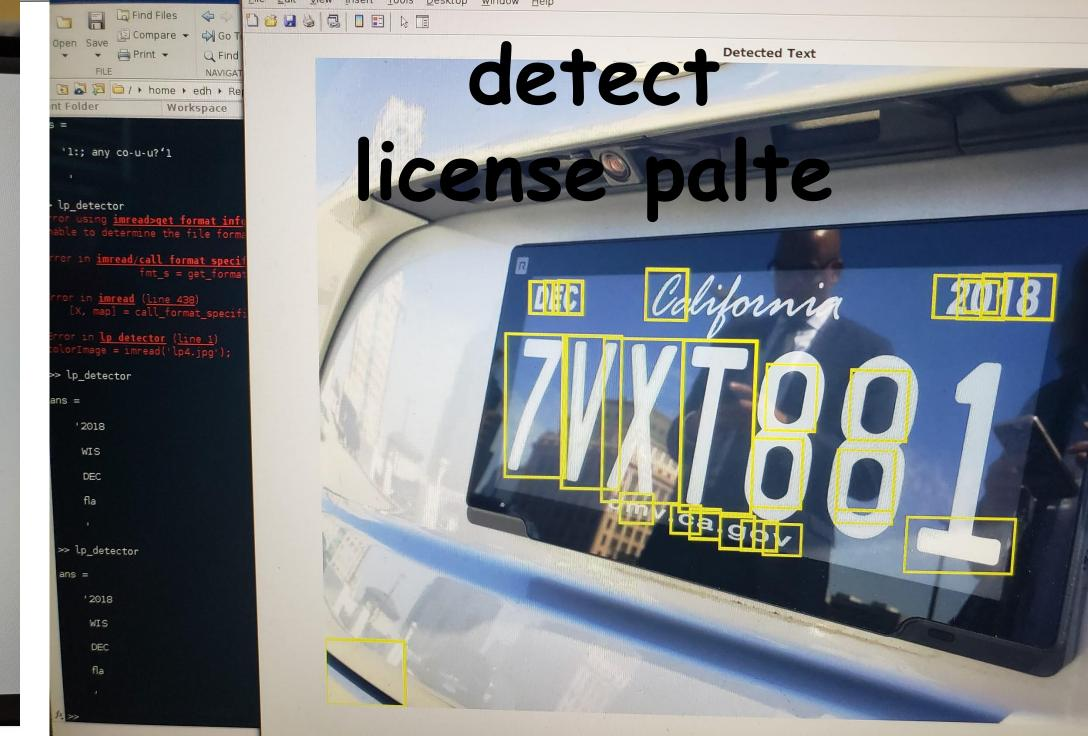


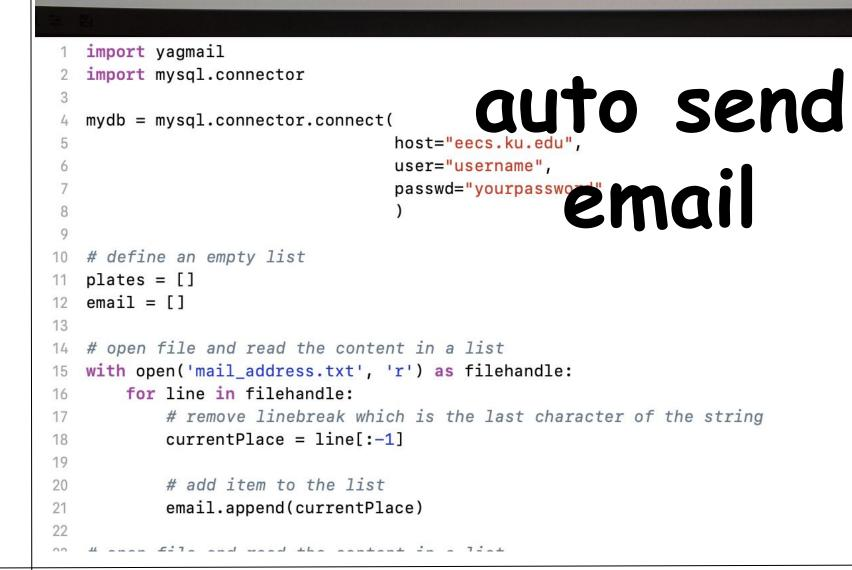
Drone Parking Lot Management System (Team No. 18) Fan Ye (CS), Guanyu Li (CS), Hanwen Jia (CS), Hidalgo Danie (CS), Xingjian Ding (CS)

Description & Purpose

- Our software can automatically analyze and identify vehicle information by transmitting images through drones and process them accordingly.
- The project was inspired by everyday life. Conducive to drones to deal with complex traffic environments and unexpected situations, saving manpower and improving efficiency.
- The end result of this system will be a combination with the drone and software.

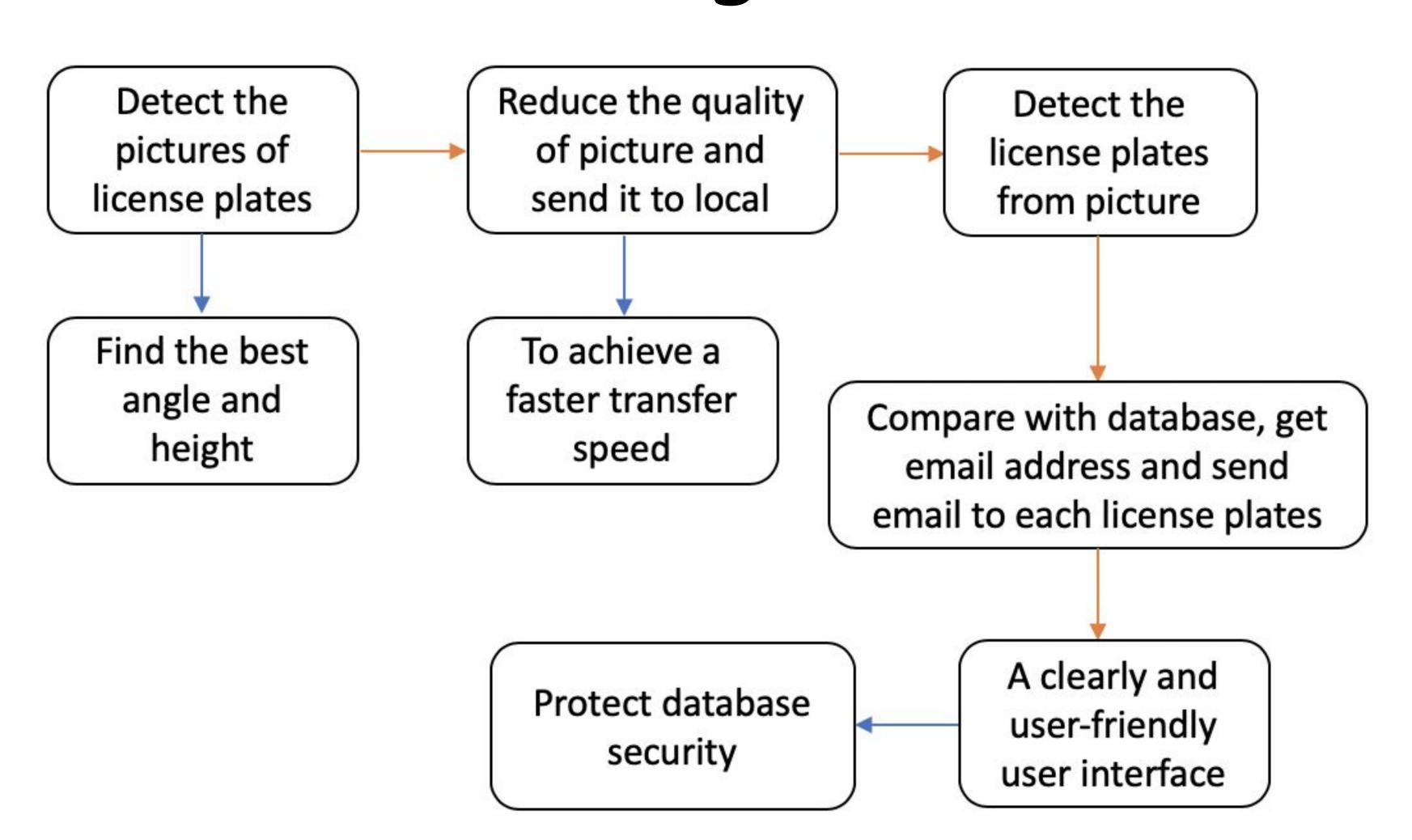








Design



Ethical & Intellectual Property Issues

- Our application is majorly based on the DJL drone and accessories apps.
- auto send email -- import a module call yagamil https://github.com/kootenpv/yagmail#install